

# REBUILDING THE EXISTING SUPPORTIVE HOUSING AT ALAMEDA POINT (RESHAP) - DEVELOPMENT PLAN- AMENDED

Project Sponsors: Alameda Point Collaborative, Building Futures, Operation Dignity, and MidPen Housing Corporation (Collaborating Partners)

Prepared by: David Baker Architects, Plural Studio, CBG, Inc.

May 8, 2023, Amended December 11, 2023

























# **Providing Housing for Veterans, Formerly Homeless** Families, and Survivors of Domestic Violence

Alameda Point Collaborative (APC), Building Futures (BFWC), and Operation Dignity (OD) currently lease 34 acres of land at the former Naval Air Station from the City, pursuant to terms of long term legally binding agreements by rights conveyed through the Base Realignment and Closure Act. The three organizations utilize the aging Navy structures to collectively provide affordable housing and supportive services to over 500 formerly homeless residents. Together, they provide job skills training, mental health counseling, access to nutritious meals, opportunities for social enterprise, and opportunities to break the cycle of homelessness.

### A Shared Vision to End Homelessness

Alameda Point Collaborative (APC), Building Futures (BFWC), and Operation Dignity (OD) are partnering with MidPen to design, construct, own and operate new high quality housing at Alameda Point. RESHAP will create a cohesive community providing high quality and stable housing with enhanced services for the residents while also re-energizing the Main Street Neighborhood. Each partner brings specialized and complementary skills and experience to RESHAP.

APC was formed in 1999 to help families and individuals break the cycle of homelessness and poverty. APC now provides over 350 formerly homeless residents, including 200 children and youth, with the safety and stability of a place to call home. All residents will continue to have access to life and job skills training and substance abuse and mental health counseling provided by a team of highlyskilled professionals.

BFWC was founded in 1988 and provides a continuum of care, resources, programs, and services to help Alameda County residents build futures free from homelessness and family violence. BFWC currently provides 52units of permanent housing at Bessie Coleman Court located at Alameda Point. Services provided to the community include a 24-hour crisis line, a domestic violence outreach program providing support groups, and individual support and resources.

OD was founded in 1993 and assists homeless veterans and their families by providing emergency, transitional, and permanent housing and mobile outreach for homeless veterans in Alameda County. At Alameda Point, OD currently provides a mix of permanent supportive housing and transitional housing in 28 units at Dignity Commons. OD offers housing and employment search support, nutritious meals, veteran peer support, assistance accessing VA and other benefits, and connections to physical and mental health care.

MidPen was founded in 1970 to address concerns over the lack of affordable housing in the San Francisco Bay Area. As one of the largest developers and owners of high-quality affordable rental housing in Northern California, MidPen has developed and rehabbed over 8,500 affordable homes and has provided housing solutions for low-income working families, seniors, and individuals with special needs. MidPen builds and manages properties to be long-term community assets.













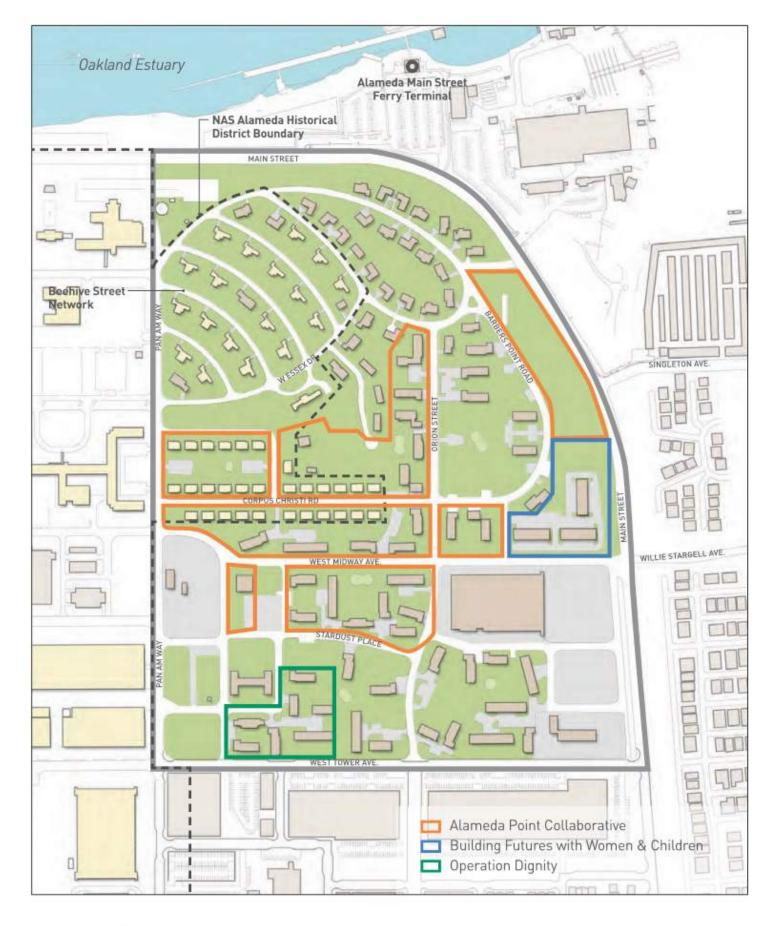




HISTORY OF PROVIDING SUPPORTIVE HOUSING

21510

12.11.2023























21510

date:

12.11.2023





Throughout the summer and fall of 2015, the Collaborating Partners and David Baker Architects created and implemented a highly collaborative resident engagement process before developing the site plan. With nearly 500 residents living at the existing housing, the Collaborating Partners recognized the community's value in being an integral part of the planning process. **Engagement opportunities** included:community-wide design input meetings, monthly meetings with each provider's residents, focus groups with Collaborating Partners' staff, 1-on-1 interviews and other meetings as needed





Over 100 residents participated in each of the community-wide design meetings. The Collaborating Partners received over 600 comments regarding the housing types, indoor amenities, outdoor amenities, and site circulation. Common feedback we received included:

- Desire for variety of housing types to meet needs for family size, security, and accessibility
- Multi-purpose community spaces
- Street lighting
- Priority for people and bikes
- Outdoor seating, play areas, street trees

This invaluable feedback is reflected in the proposed RESHAP Development Plan's site, buildings, and open spaces.

















**COMMUNITY OUTREACH & FEEDBACK** 


21510

12.11.2023













3. OPERATION DIGNITY



4. BUILDING 8



5. BUILDING 152 - COMMISSARY



















- 2. BUNGALOWS FORMER NCO **HEADQUARTERS**
- 3. ALAMEDA FOOD BANK & RED CROSS
- 4. MAIN STREET LINEAR PARK
- 5. ALMANAC BEER CO.
- 6. BUILDING 41
- 7. ALAMEDA POINT SITE A
- 8. NAVAL AIR MUSUEM
- 9. ALAMEDA WATERFRONT PARK





















1. BIG WHITES



2. CORPUS CHRISTI RD SINGLE FAMILY HOMES



3. ALAMEDA FOOD BANK AND RED CROSS



4. MAIN STREET LINEAR PARK



5. ALMANAC BEER & CO.



6. BUILDING 41



7. ALAMEDA POINT MULTIFAMILY DEVELOPMENT



8. ALAMEDA NAVAL AIR MUSUEM



9. ALAMEDA WATERFRONT PARK















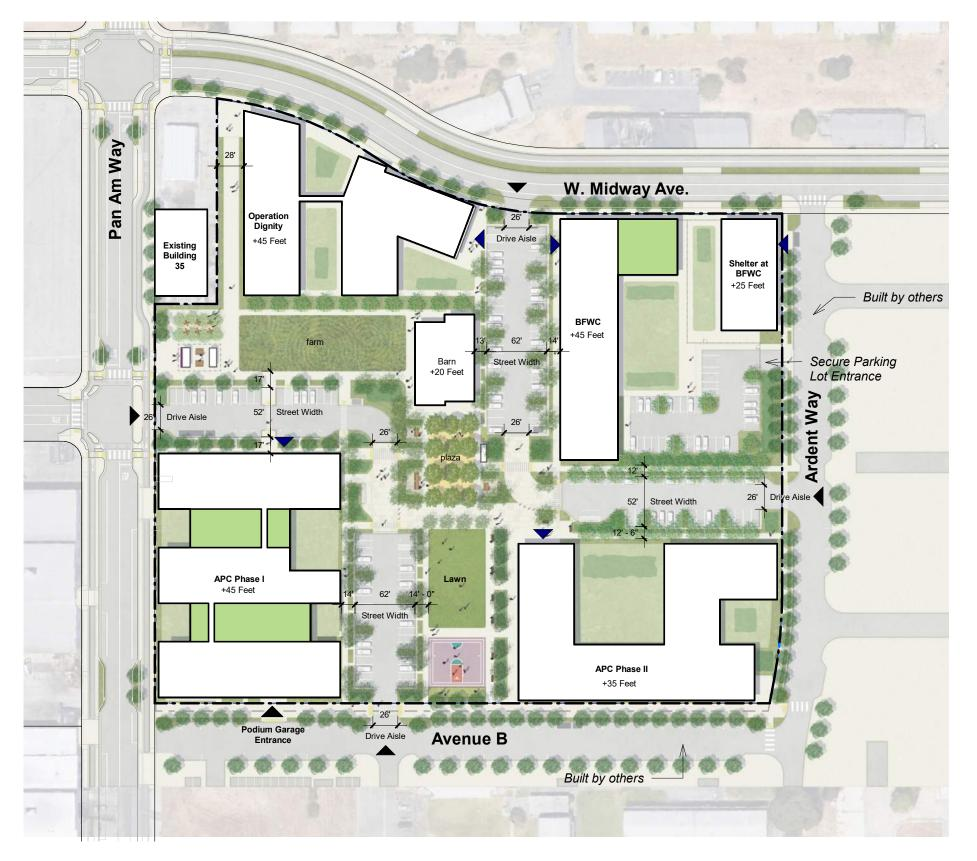


### MINIMUM PROPOSED SETBACKS:

0 FEET - W. MIDWAY AVE 0 FEET - PAN AM WAY 0 FEET - ARDENT WAY 0 FEET - AVENUE B

ALL BUILDINGS HEIGHTS LIMITED TO +/- 50 FEET

- Building locations are approximate and not final.
- Planting shown is preliminary and represents intent. Locations and quantity subject to change.



Illustrative Site Plan - Phasing

1" = 100'-0"













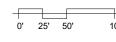







**ILLUSTRATIVE PLAN - ALL PHASES** 





21510 scale: As indicated date: 12.11.2023









# LIVING IN **DIGNITY AND HIGH QUALITY** HOUSING































**CHARACTER IMAGES** 

**CULTIVATING COMMUNITY WITH ACTIVITIES & OPPORTUNITIES** TO SOCIALIZE





































# **DYNAMIC OPEN SPACES TO BUILD COMMUNITY**


































PROVIDING JOB OPPORTUNITIES WHILE ENHANCING THE URBAN AGRICULTURE CHARACTER OF THE MAIN STREET NEIGHBORHOOD

















**INCLUDES A TOTAL OF 332 RESIDENTIAL** UNITS, A MINIMUM OF 324 OF WHICH WILL BE LOW AND VERY LOW INCOME UNITS, IN ADDITION TO UP TO 8 MANAGER'S UNITS

ALL BUILDING HEIGHTS LIMITED TO +/- 50' HEIGHT

UP TO 40,000 SF NON-RESIDENTIAL COMMERCIAL USES INCLUDING ADMIN OFFICES.

# **LEGEND**

RESIDENTIAL FLATS SHELTER

RESIDENT SERVICES

COMMUNITY SPACE

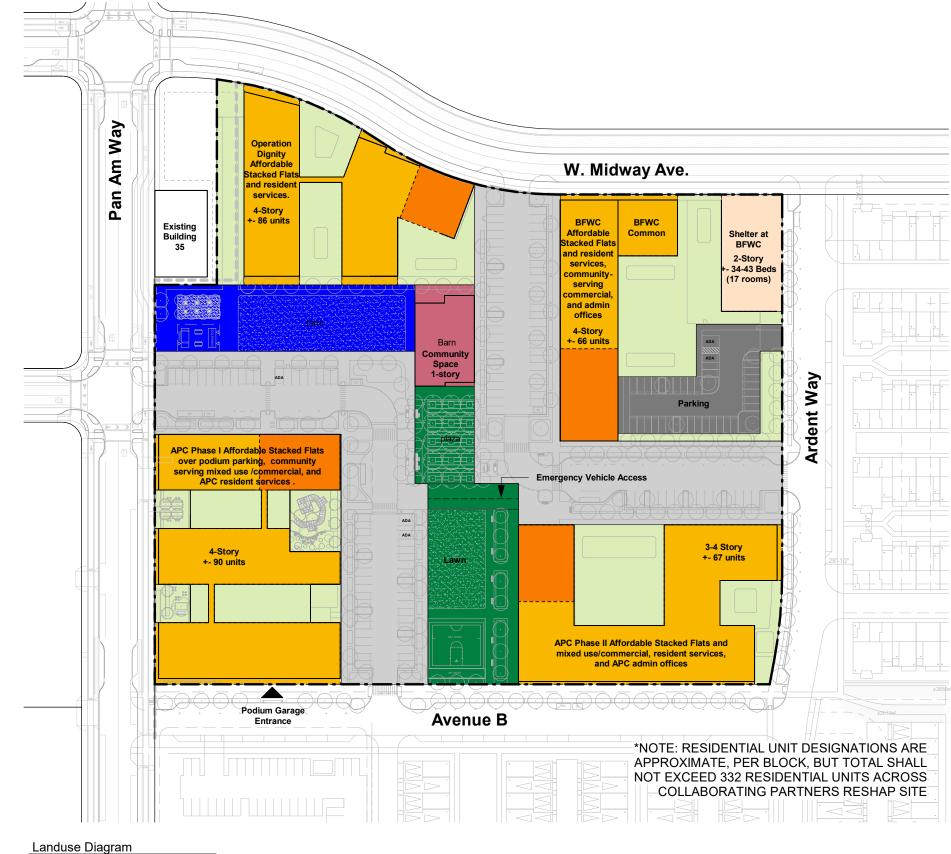
OPEN SPACE - NEIGHBORHOOD

**OPEN SPACE - RESIDENTS** 

**FARM** 

**PARKING** 

STREET















1" = 100'-0"

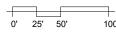












21510 scale: As indicated 12.11.2023

TOTAL ESTIMATED OPEN SPACE = 117,300 SF

SQUARE FOOTAGES OF OPEN SPACE ARE APPROXIMATE AND SUBJECT TO CHANGE.

PROJECT TO COMPLY WITH BAY-FRIENDLY LANDSCAPING SCORECARD AND WATER EFFICIENT LANDSCAPE ORDINANCE (WELO) REQUIREMENTS.

# **LEGEND**

PRIVATE PARK / PASSAGE

PRIVATE PLAZA

PRIVATE COURTYARD

**FARM** 

















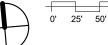
1" = 100'-0"











21510 scale: As indicated 12.11.2023

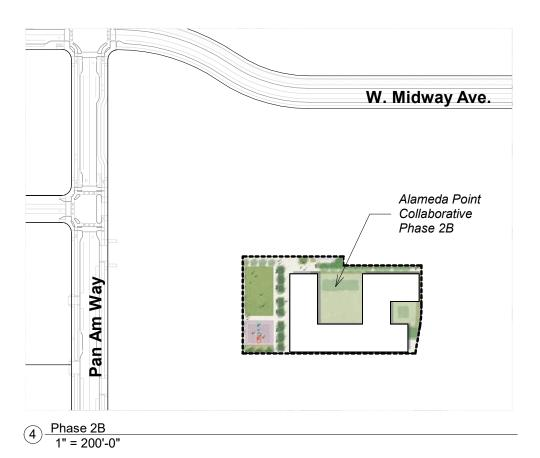




3 Phase 2A 1" = 200'-0"



2 Phase 1B 1" = 200'-0"



\*This reflects estimated phasing. Final phasing to be dependent on financing.















**ILLUSTRATIVE SITE PLAN -PHASING** 

21510 scale: 1" = 200'-0"

date: 12.11.2023

15

# **LEGEND**

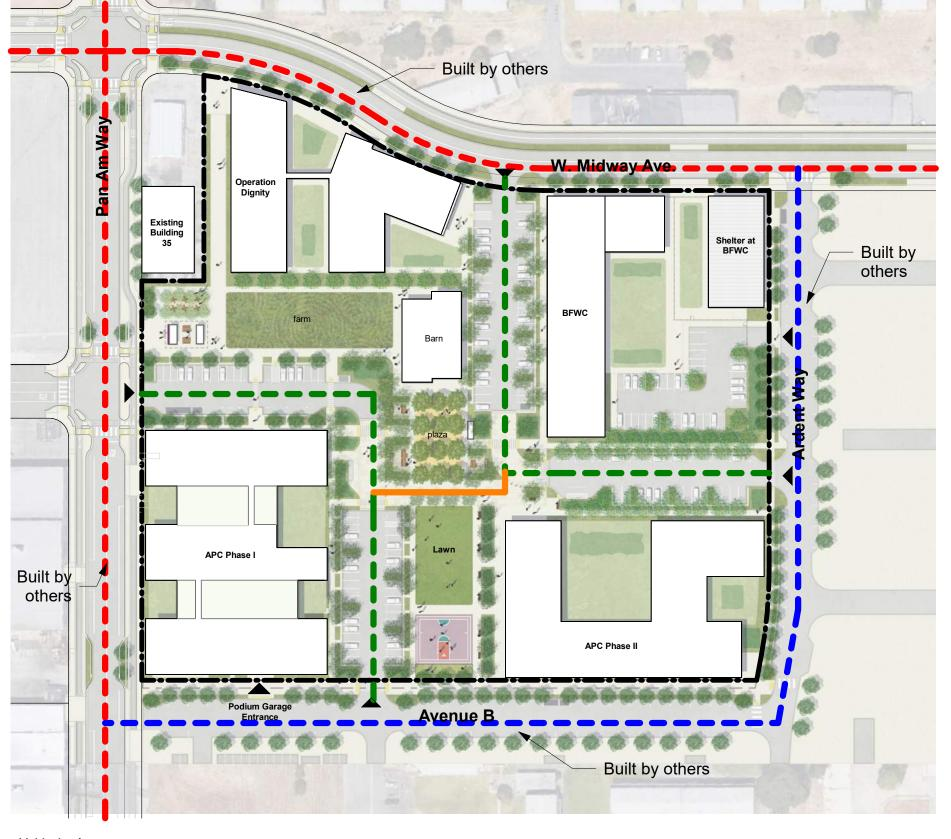
RESHAP SITE

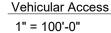
**EXISTING ARTERIAL ROAD** TO BE IMPROVED, Per Main Street Specific Plan

NEW LOCAL STREETS, Per Main Street Specific Plan

NEW INTERNAL STREETS

EMERGENCY VEHICLE ACCESS

























scale: As indicated date: 12.11.2023

# **PARKING**:

(APC) GARAGE: 55 SPACES

(APC) NON GARAGE: 42 SPACES

**BFWC**: 66 SPACES (includes 33 secured parking, 2 passenger loading, 31 on-street)

OD: **52 SPACES** 

TOTAL: 215 SPACES

FINAL LOCATIONS OF PARKING SUBJECT TO CHANGE BASED ON FUTURE COORDINATION.

# **LEGEND**

ALAMEDA POINT COLLABORATIVE NON-GARAGE PARKING (APC)

BUILDING FUTURES PARKING (BFWC)

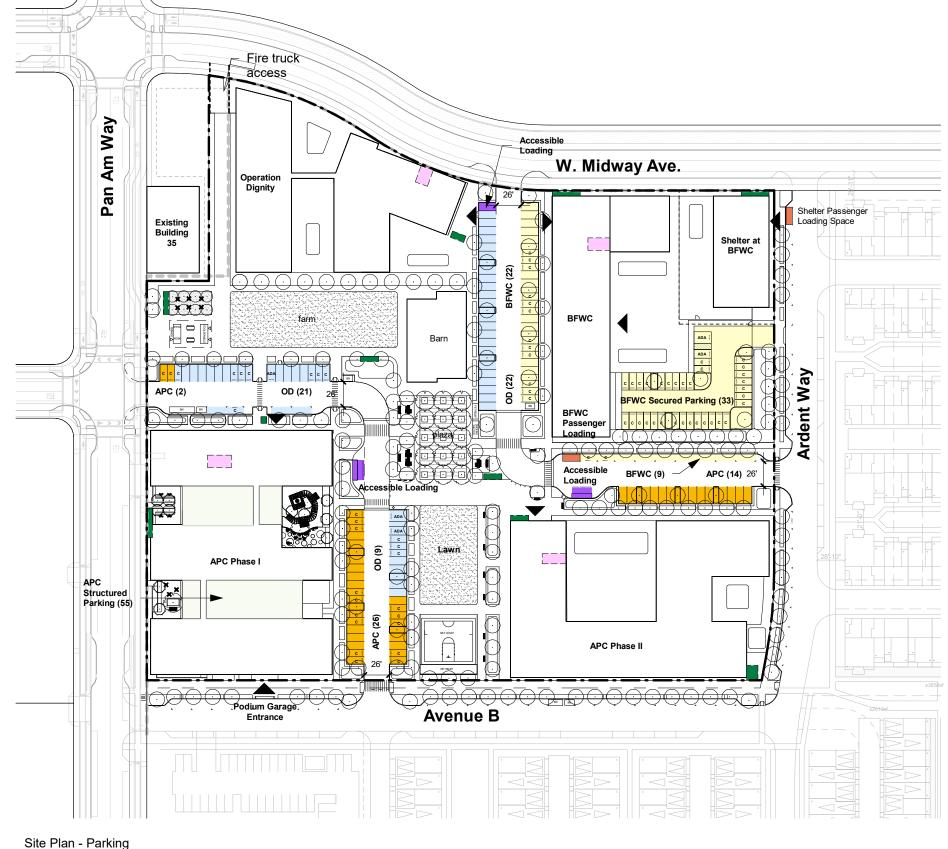
OPERATION DIGNITY PARKING (OD)

SHORT-TERM BICYCLE PARKING

INTERIOR SECURE BICYCLE PARKING

ACCESSIBLE LOADING SPACE

PASSENGER LOADING SPACE



**PARKING & BICYCLE PLAN** 













1" = 100'-0"

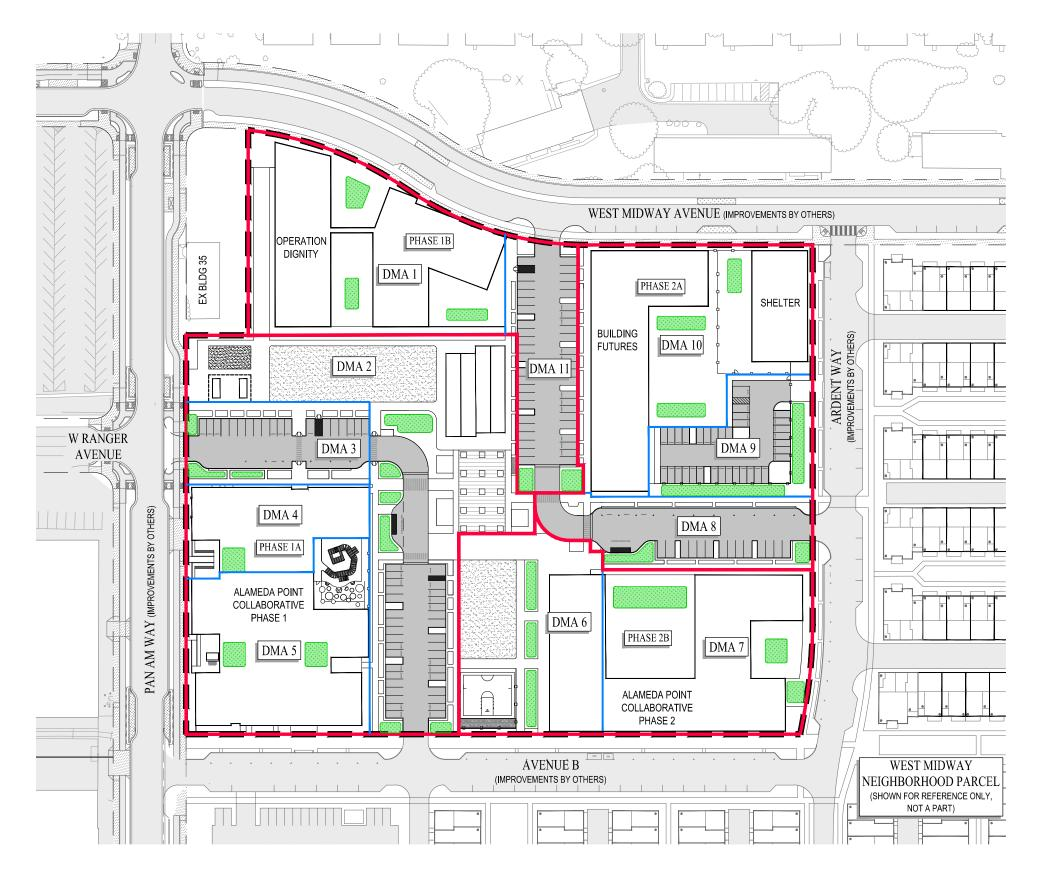






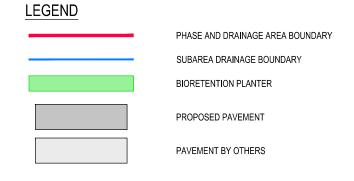


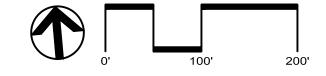
21510 scale: As indicated 12.11.2023



DRAINAGE MANAGEMENT AREA SUMMARY TABLE					
DMA#	TOTAL AREA (SF±)	TOTAL IMPERVIOUS AREA (SF±)	TOTAL PERVIOUS AREA (SF±)	REQUIRED BIORETENTION AREA (SF±)	PROVIDED BIORETENTION AREA (SF±)
1	44,264	35,411	8,853	1,452	1,539
2	66,037	52,830	13,207	2,166	2,166
3	16,445	13,156	3,289	539	670
4	15,613	12,490	3,123	512	574
5	35,619	28,495	7,124	1,168	1,168
6	32,104	25,683	6,421	1,053	1,385
7	38,597	30,878	7,719	1,266	2,624
8	19,931	15,945	3,986	654	822
9	17,270	13,816	3,454	566	2,401
10	46,599	37,279	9,320	1,528	1,909
11	17,698	14,374	3,594	589	784
TOTAL	350,177	280,357	70,090	11,493	16,042

- FINAL DRAINAGE MANAGEMENT AREAS TO BE DETERMINED IN LATER STAGES OF DESIGN.
- BIORETENTION PLANTERS TO BE SIZED IN ACCORDANCE WITH THE CURRENT VERSION OF THE ALAMEDA COUNTY CLEAN WATER PROGRAM C.3 STORMWATER TECHNICAL GUIDANCE MANUAL.















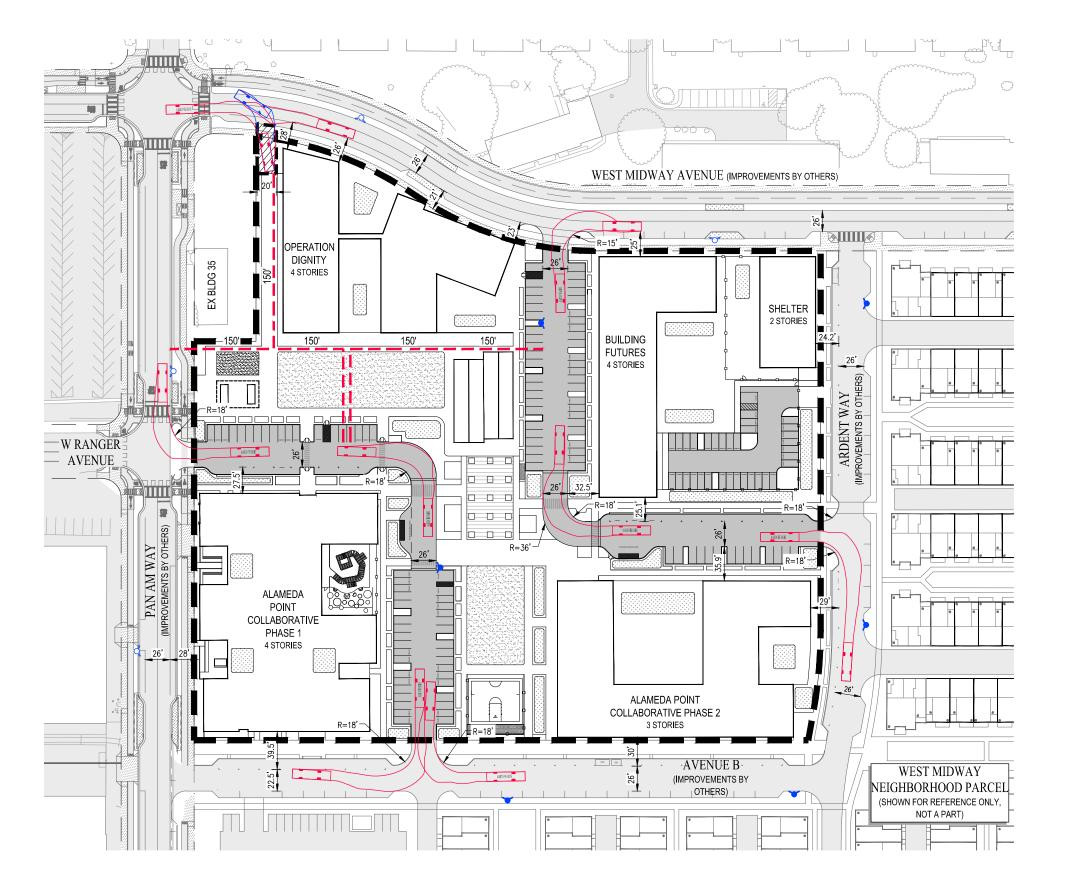




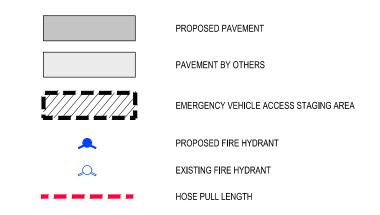



**CONCEPTUAL STORMWATER** TREATMENT PLAN

1087-022 scale: 1" = 100' date: 12.11.2023



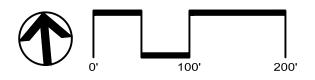
# **LEGEND**





#### NOTES

- BUILDING FIRE DEPARTMENT CONNECTIONS (FDC) FOR EACH BUILDING SPRINKLER SYSTEM TO BE WITHIN 100' OF A FIRE HYDRANT.
- THE ROOF EAVE HEIGHT OF EACH BUILDING IS GREATER THAN 30 FEET, UNLESS OTHERWISE NOTED. AN AERIAL FIRE APPARATUS ACCESS ROAD IS LOCATED NOT LESS THAN 15 FEET AND NOT GREATER THAN 30 FEET FROM EACH BUILDING WITH AN EAVE HEIGHT GREATER THAN 30 FEET AND IS POSITIONED PARALLEL TO ONE ENTIRE SIDE OF EACH BUILDING PER THE CA FIRE CODE.













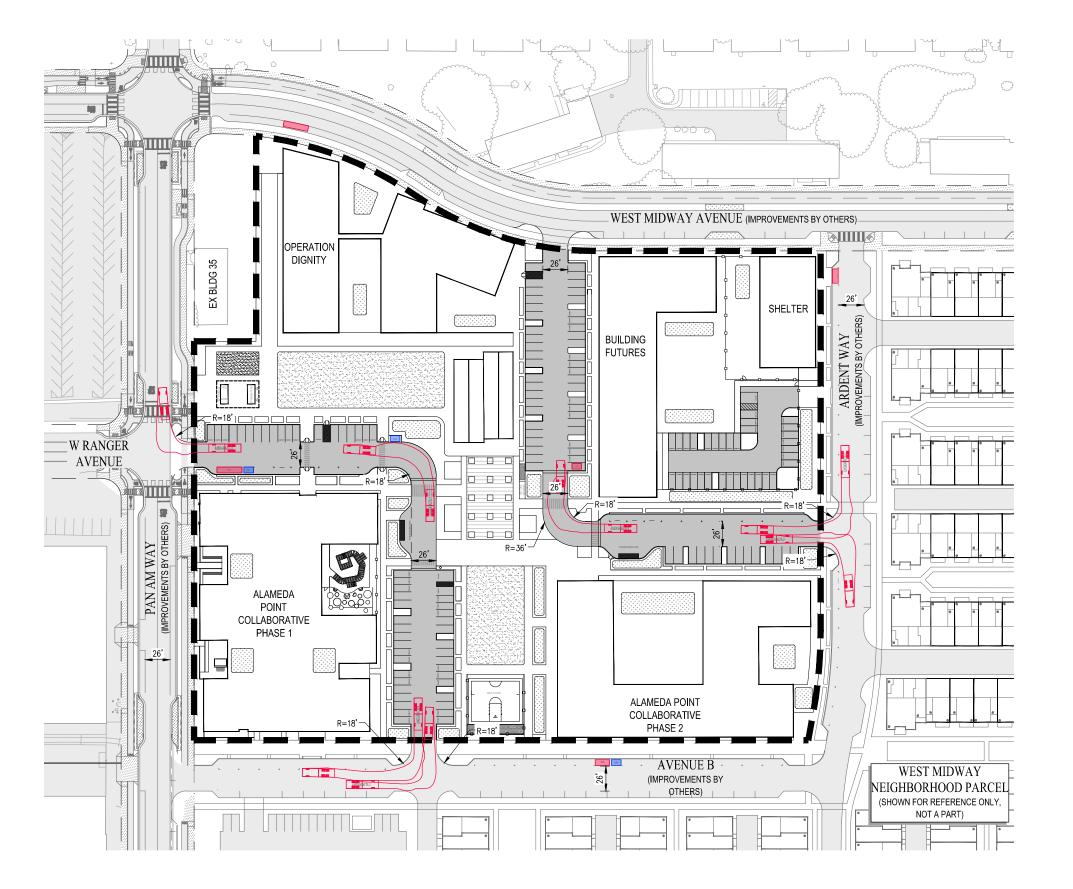






1087-022 scale: 1" = 100'

date: 12.11.2023

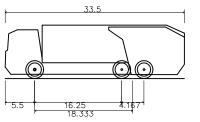






- CURB RAMPS TO BE PROVIDED AT STAGING AREAS FOR ROLLOUT OF BINS ON COLLECTION DAYS.
   BIN SIZING FOR EACH BUILDING TO MEET ACI STORAGE
- REQUIREMENTS.

  3. BINS TO BE STORED WITHIN EACH BUILDING AND ROLLED OUT TO STAGING AREA ON COLLECTION DAY.



ALAMEDA GARBAGE TRUCK Overall Length Overall Width Overall Body Height
Min Body Ground Clearance
Track Width
Lock—to—lock time
Wall to Wall Turning Radius

